Indicates a change in project cost
Indicates removed from TIP (cost not reflected in total)
Indicates a project moved in from another TIP element
Indicates a project moved out to another TIP element (cost not reflected in total)
Indicates a new addition to the TIP
Indicates a new funding category

## Regional Highway Program

#### FEDERAL-AID TARGET PROJECTS

Congestion Mitigation and Ai	r Quality Improvement Program	Federal Funds	State Funds	Total
Bellingham	602493 Pulaski Blvd**	\$1,600,000	\$400,000	\$2,0
Boston	604761 South Bay Harbor Trail (construction)	\$3,080,000	\$770,000	\$3,8
Boston	601274 Tremont Street, Phase 1	\$0	\$0	
Somerville	604331 Somerville Community Path, Phase 1	\$0	\$0	
Weymouth	114906 Route 53 (Washington Street)/Middle Street	\$1,820,656	\$455,164	\$2,2
		Federal Funds	State/Local Funds	Total
Boston Region	Regionwide CMAQ Program	\$1,600,000	\$400,000	\$2,0
	Congestion Mitigation and Air Quality Improvement Program Total	\$8,100,656	\$2,025,164	\$10,12
		Minimum CM	AQ Regional Target	
National Highway System		Federal Funds	State Funds	Total
Canton, Randolph & Westwood	87800 Route 128 Improvement Program Contract 3, Year Four of Six**	\$5,600,000	\$1,400,000	\$7,0
Dedham, Needham & Westwood	603206 Route 128 Improvement Program Contract 4, Year Two of Six**	\$8,000,000	\$2,000,000	\$10,0
Needham & Wellesley	603711 Route 128 Improvement Program Contract 5, Year One of Six**			
	National Highway System Total	\$13,600,000	\$3,400,000	\$17,00



tal Funds 2,000,000 3,850,000 \$0 \$0 2,275,820 tal Funds 2,000,000 **125,820** \$0

*Total Funds* \$7,000,000 \$10,000,000 \$0 **\$17,000,000**  previous amount/notes

\$1,456,000 project removed from TIP \$3,487,611 moved to 2011 \$1,750,000

\$1,550,000

*previous amount/notes* \$4,630,368 \$6,073,682 \$5,048,780 contract not ready until 2012

# Staff Recommendation Option One 2010 Element of the FFYs 2010 - 2013 TIP

Surface Transportation Progr	am	Federal Funds	State Funds	Total Funds	previous amount/notes
Arlington	604687 Massachusetts Ave	\$0	\$0	\$2,650,000	\$2,650,000 moved to 2012
Bellingham	602493 Pulaski Blvd**	\$8,805,208	\$2,201,302	\$11,006,510	\$7,500,000
Boston	601274 Tremont Street, Phase 1	\$0	\$0	\$0	\$744,000 project removed from TIP
Danvers/Peabody	87612 Route 128 at Route 35 and Route 62**	\$7,360,000	\$1,840,000	\$9,200,000	\$3,000,000
Lexington	602133 Intersection Improvements at Route 2A and Waltham St	\$1,289,560	\$322,390	\$1,611,950	moved in from 2011, was \$1M
Everett	602382 Route 99 (Broadway)	\$1,947,312	\$486,828	\$2,434,140	\$2,161,720
Norwood	604916 Pleasant St at Morse St	\$738,496	\$184,624	\$923,120	\$600,000
Weymouth	601630 Route 18**	\$0	\$0	\$0	\$10,700,000 moved to 2012, 2013
	Surface Transportation Program Total	\$20,140,576	\$5,035,144	\$25,175,720	
Highway Safety Improvement	Program (HSIP) Project	Federal Funds	State Funds	Total Funds	
Danvers/Peabody	87612 Route 128 at Route 35 and Route 62**	\$3,437,368	\$859,342	\$4,296,710	
	Highway Safety Improvement Program Total	\$3,437,368	\$859,342	\$4,296,710	
		Minimum H	SIP Regional Target	\$4,296,710	
Surface Transportation Prog	am/Enhancement	Federal Funds	State Funds	Total Funds	previous amount/notes
Ipswich	North Green Improvements (Construction)	\$0	\$0	\$0	\$1,076,235 moved to 2011
	Surface Transportation Program/Enhancement Total	\$0	\$0	\$0	
	Tof	al Regional Targ	et Programming	\$56,598,250	programming less target
	Boston Region MPO	0		\$56,607,514	\$9,264
FEDERAL AID NON-TAH				<i>\\\\\\\\\\\\\\\\\\\\\\\\\\\\\\\\\\\\\</i>	$\psi$ , $20$ .
High-Priority Projects (TEA-2		Federal Funds	State/Local Funds	Total Funds	previous amount/notes
Boston	Huntington Ave/Symphony Area Streetscape Constriction (HPP 447)	\$2,140,232	\$535,058	\$2,675,290	previous amount, notes
Boston	Huntington Ave/Symphony Area Streetscape Construction (HPP 1811)	\$820,080	\$205,020	\$1,025,100	
		ψ020,000	φ205,020	$\psi_{1,023,100}$	

High-Priority Projects (TEA-21)		Federal Funds	State/Local Funds	Total
Boston	Huntington Ave/Symphony Area Streetscape Constriction (HPP 447)	\$2,140,232	\$535,058	\$2,6
Boston	Huntington Ave/Symphony Area Streetscape Construction (HPP 1811)	\$820,080	\$205,020	\$1,02

## Staff Recommendation Option One 2010 Element of the FFYs 2010 - 2013 TIP

High-Priority Projects (S	SAFETEA-LU)	Federal Funds	State/Local Funds	Total Funds	previous amount/notes
Boston	Warren St/Blue Hill Ave Construction (HPP 2129)	\$0	\$0	\$0	\$2,692,496 moved to 2011
Boston	Melnea Cass Blvd Construction (HPP 756)	\$0	\$0	\$0	\$2,423,248 moved to 2012
Boston	Melnea Cass Blvd Construction (HPP 4284)	\$0	\$0	\$0	\$5,007,375 moved to 2013
Hudson & Stow	604531 Assabet River Rail Trail (Design) (HPP 1761)**	\$0	\$0	\$0	\$326,250 programming dependent on the Plan
Quincy	604664 Quincy Center Concourse, Phase II**	\$6,008,850	\$1,502,213	\$7,511,063	project moved in from 2009
Somerville	604331 Somerville Community Path, Phase 1 Construction (HPP 2782)	\$0	\$0	\$0	\$1,012,389 moved to 2011
Somerville	Assembly Square Construction (HPP 4281)	\$0	\$0	\$0	\$6,259,219 programmed in 2009 TIP
Somerville	605219 Improvements to Broadway in East Somerville Construction (HPP 431)*	\$1,987,798	\$496,950	\$2,484,748	
Walpole	605187 Washington St Construction (HPP 2431)	\$1,259,860	\$314,965	\$1,574,825	now reflect total available earmark
		High-Priori	ty Projects Total	\$15,271,026	

\* Additional money to be provided from outside sources

\*\* Project that should be included in the Plan

Total Federal-Aid Highway Program

## Staff Recommendation Option One FFY 2011 Element of the FFYs 2010 - 2013 TIP

Indicates a change in project cost
Indicates removed from TIP (cost not reflected in total)
Indicates a project moved in from another TIP element
Indicates a project moved out to another TIP element (cost not reflected in total)
Indicates a new addition to the TIP
Indicates a new funding category


## Regional Highway Program

### FEDERAL-AID TARGET PROJECTS

Congestion Mitigation and A	ir Quality Improvement Program	Federal Funds	State Funds	
Concord & Lincoln	602984 Route 2 (Crosby's Corner)**	\$8,000,000	\$2,000,000	
Somerville	604331 Somerville Community Path, Phase 1	\$2,790,089	\$697,522	
		Federal Funds	State/Local Funds	
Boston Region	Regionwide CMAQ Program	\$1,600,000	\$400,000	
	Congestion Mitigation and Air Quality Improvement Program Total	\$12,390,089	\$3,097,522	

Minimum CMAQ Regional Target

National Highway System			Federal Funds	State Funds	Та
Canton, Randolph & Westwood	087800	Route 128 Improvement Program Contract 3, Year Five of Six**	\$4,800,000	\$1,200,000	\$
Dedham, Needham & Westwood	603206	Route 128 Improvement Program Contract 4, Year Three of Six**	\$9,600,000	\$2,400,000	\$1
Needham & Wellesley	603711	Route 128 Improvement Program Contract 5, Year Two of Six**	\$0	\$0	
		National Highway System Total	\$14,400,000	\$3,600,000	\$18
Surface Transportation Progra	m		Federal Funds	State Funds	Та
Concord & Lincoln	602984	Route 2 (Crosby's Corner)	\$2,542,189	\$635,547	\$
Danvers/Peabody	87612	Route 128 at Route 35 and Route 62**	\$9,988,232	\$2,497,058	\$1
Somerville	601820	Beacon Street	\$0	\$0	
		Surface Transportation Program Total	\$12,530,421	\$3,132,605	\$15



*Total Funds* \$10,000,000 \$3,487,611 *Total Funds* \$2,000,000 **\$15,487,611** *\$0* 

> *Total Funds* \$6,000,000 \$12,000,000 \$0

18,000,000

*Total Funds* \$3,177,736 \$12,485,290 **\$0 15,663,026**  previous amount/notes

moved from 2010

\$1,550,000

*previous amount/notes* \$9,000,000 \$8,000,000 \$10,527,000 contract not ready until 2012

previous amount/notes

\$1,319,690 moved to 2013

## **Staff Recommendation Option One** FFY 2011 Element of the FFYs 2010 - 2013 TIP

Highway Safety Improvement	t Progran	n (HSIP) Project	Federal Funds	State Funds	Total Funds
Concord & Lincoln	602984	Route 2 (Crosby's Corner)**	\$3,437,368	\$859,342	\$4,296,71
		Highway Safety Improvement Program Total	\$3,437,368	\$859,342	\$4,296,71
			Λ	Ainimum HSIP Regional Target	\$4,296,71
Surface Transportation Prog	am/Enha	ancement	Federal Funds	State Funds	Total Fund
Ipswich		North Green Improvements (Construction)	\$860,988	\$215,247	\$1,076,23
-		Surface Transportation Program/Enhancement Total	\$860,988	\$215,247	\$1,076,23
			Total Regio	onal Target Programming	\$54,523,58
		*Boston Reg	-	al Target with State Match	\$54,184,15
*Boston Region MPO Target minus AC pro	jects and ongo	bing programs is then actualized by 4% for 2011	-	-	
		state target	\$54,526,295	state target less AC/programs	\$8,553,394
		less AC/programs multiplied by 1.04	\$8,895,530	difference	\$342,136
		state target less difference (new target)	\$54,184,159		
FEDERAL AID NON-TAI	RGET PI	ROJECTS			
High-Priority Projects (SAFE	TEA-LU	)			
Boston		Warren St/Blue Hill Ave Construction (HPP 2129)	\$2,153,997	\$538,499	\$2,692,49
Boston		Melnea Cass Blvd Construction (HPP 756)	\$1,938,598	\$484,650	\$2,423,24
Boston		Melnea Cass Blvd Construction (HPP 4284)	\$4,005,900	\$1,001,475	\$5,007,37
Somerville	604331	Somerville Community Path, Phase 1 Construction (HPP 2782)	\$809,911	\$202,478	\$1,012,38
			Hi	gh-Priority Projects Total	\$11,135,50
** Project that should be included in the Pla	n			Total Highway Program	

otal Funds	
\$4,296,710	
\$4,296,710	
\$4,296,710	
Total Funds	
\$1,076,235	
\$1,076,235	
\$54,523,582	
\$54,184,159	
, , ,	

#### previous amount/notes moved from 2010

programming less target -\$339,423

\$2,692,496 \$2,423,248 \$5,007,375 \$1,012,389 \$11,135,508

moved in from 2010 moved in from 2010 moved in from 2010 moved in from 2010


## Staff Recommendation Option One FFY 2012 Element of the FFYs 2010 - 2013 TIP

Indicates a change in project cost
Indicates removed from TIP (cost not reflected in total)
Indicates a project moved in from another TIP element
Indicates a project moved out to another TIP element (cost not reflected in total)
Indicates a new addition to the TIP
Indicates a new funding category

## Regional Highway Program

#### FEDERAL-AID TARGET PROJECTS

Congestion Mitigation and A	ir Quality Improvement Program	Federal Funds	State/Local Funds	Total Funds	
Boston Region	Regionwide CMAQ Program	\$1,600,000	\$400,000	\$2,000,000	\$1,550,000
	Congestion Mitigation and Air Quality Improvement Program Total	\$1,600,000	\$400,000	\$2,000,000	
		Minimum (	CMAQ Regional Target	\$0	
National Highway System		Federal Funds	State Funds	Total Funds	
Canton, Randolph & Westwood	087800 Route 128 Improvement Program Contract 3, Year Six of Six**	\$4,800,000	\$1,200,000	\$6,000,000	\$5,150,243
Dedham, Needham & Westwood	603206 Route 128 Improvement Program Contract 4, Year Four of Six**	\$9,600,000	\$2,400,000	\$12,000,000	\$13,926,318
Needham & Wellesley	603711 Route 128 Improvement Program Contract 5, Year One of Six**	\$9,600,000	\$2,400,000	\$12,000,000	\$12,424,220
	National Highway System Total	\$24,000,000	\$6,000,000	\$30,000,000	
Surface Transportation Prog	gram	Federal Funds	State Funds	Total Funds	
Arlington	604687 Massachusetts Ave	\$2,120,000	\$530,000	\$2,650,000	moved from 2010
Concord & Lincoln	602984 Route 2 (Crosby's Corner)**	\$8,400,000	\$2,100,000	\$10,500,000	
Somerville	Magon Square			\$0	\$3,100,000 ARRA funded
Weymouth	601630 Route 18 **	\$3,437,368	\$859,342	\$5,250,000	from 2010 and split (2012 and 2013
	Surface Transportation Program Total	\$8,400,000	\$2,100,000	\$18,400,000	
Highway Safety Improveme	nt Program (HSIP) Project	Federal Funds	State Funds	Total Funds	
Concord & Lincoln	602984 Route 2 (Crosby's Corner)**	\$3,437,368	\$859,342	\$4,296,710	
	Highway Safety Improvement Program Total	\$3,437,368	\$859,342	\$4,296,710	
			HSIP Regional Target	\$4,296,710	



# Staff Recommendation Option One FFY 2012 Element of the FFYs 2010 - 2013 TIP

Surface Transporta	ition Program/Enhancement	Federal Funds	State Funds	Total F
Cambridge	605188 Cambridge Common (Construction)			
	Surface Transportation Program/Enhancement Total	\$0	\$0	
		Total Regional Ta	rget Programming	\$54,696
	*Boston Region M	APO Regional Targ	get with State Match	\$54,687
	*Boston Region MPO Target minus AC projects and ongoing programs is then actuallized by 4% for 2	011 and 2012		
		\$55,388,323 te t	arget less AC/programs	\$8,591,61
	less AC/programs multiplied by 1.04 for 2011 and 2012	\$9,292,689	difference	\$701,076
	state target less difference (new target)	\$54,687,247		
FEDERAL AID N	NON-TARGET PROJECTS			
High-Priority Proje	ects (TEA-21)	Federal Funds	State/Local Funds	Total F
Weymouth	601630 Route 18 Construction**	\$10,065,631	\$2,516,408	\$12,58
High-Priority Proje	ects (SAFETEA-LU)			
Arlington	604687 Massachusetts Ave Construction (HPP 47)	\$1,157,597	\$289,399	\$1,44
High-Priority Proje	ect (SAFETEA-LU) Other Match			
Section 129		Federal Funds	Other Funds	Total F
Arlington	604687 Massachusetts Ave Construction	\$750,000		\$75
		High-Pric	ority Projects Total	\$14,779
** Project that should be incl	uded in the Plan	e	Highway Program	

Funds	¢1.000.000 1. <b>0</b> 010
\$0	\$1,000,000 moved to 2013
<b>\$0</b>	
96,710	programming less target
87,247	-\$9,463
513	
76	
Funds	
82,039	moved in from 2010
46.006	1: 6 2010
46,996	moved in from 2010
Funds	
50,000	moved in from 2010
9,035	

## Staff Recommendation Option One FFY 2013 Element of the FFYs 2010 - 2013 TIP

## Regional Highway Program

#### FEDERAL-AID TARGET PROJECTS

#### **Congestion Mitigation and Air Quality Improvement Program**

			Federal Funds	State/Local Funds	Total Fi
Boston Region		Regionwide CMAQ Program	\$1,600,000	\$400,000	\$2,000
	Congestio	on Mitigation and Air Quality Improvement Program Total	\$1,600,000	\$400,000	\$2,000,
			Minimun	n CMAQ Regional Target	\$8,593,4
National Highway System			Federal Funds	State Funds	Total Fi
Dedham, Needham & Westwood	603206	Route 128 Improvement Program Contract 4, Year Five of Six**	\$9,600,000	\$2,400,000	\$12,000
Needham & Wellesley	603711	Route 128 Improvement Program Contract 5, Year Two of Six**	\$12,000,000	\$3,000,000	\$15,000
		National Highway System Total	\$21,600,000	\$5,400,000	\$27,000,
Surface Transportation Prog	ram		Federal Funds	State Funds	Total Fi
Concord & Lincoln	602984	Route 2 (Crosby's Corner)**	\$12,240,000	\$3,060,000	\$15,300
Somerville	601820	Beacon Street	\$1,055,752	\$263,938	\$1,319
Weymouth	601630	Route 18 **	\$9,988,232	\$2,497,058	\$6,000
		Surface Transportation Program Total	\$12,240,000	\$3,060,000	\$22,619,
Highway Safety Improvemen	t Program	(HSIP) Project	Federal Funds	State Funds	Total Fi
Concord & Lincoln	602984	Route 2 (Crosby's Corner)**	\$3,437,368	\$859,342	\$4,296
		Highway Safety Improvement Program Total	\$3,437,368	\$859,342	\$4,296,
			Minimi	ım HSIP Regional Target	\$4,296,

l Funds	
000,000	
00,000	
93,420	
l Funds	
000,000	
000,000	
00,000	
l Funds	
300,000	
319,690	moved from 2011
000,000	from 2010 to 2012 and 2013
19,690	
l Funds	
296,710	
96,710	

96,710

# **Staff Recommendation Option One** FFY 2013 Element of the FFYs 2010 - 2013 TIP

Surface Transportation Prog	ram/Enhancement	Federal Funds	State Funds	Total Funds	
Cambridge	605188 Cambridge Common (Construction)	\$800,000	\$200,000	\$1,000,000	moved in from 2012
	Surface Transportation Program/Enhancement Total	\$800,000	\$200,000	\$1,000,000	
		Total Regional Ta	arget Programming	\$56,916,400	\$141,316
	*Boston Region	MPO Regional Targ	get with State Match	\$57,057,716	
*Boston Region MPO Target minus AC pro	pjects and ongoing programs is then actualized by 4% for 2011, 2012, and 2013				
		\$57,408,851 ite	target less AC/programs	\$2,812,141	
	less AC/programs multiplied by 1.04 for 2011, 2012 and 2013	\$3,163,276	difference	\$351,135	
	state target less difference (new target)	\$57,057,716			
FEDERAL AID NON-TAI	RGET PROJECTS				
High-Priority Projects (TEA-	-21)	Federal Funds	State/Local Funds	Total Funds	
Somerville	601820 Beacon Street Construction (HPP 248)*	\$2,064,248	\$516,062	\$2,580,310	moved from 2011
		High-Pri	ority Projects Total	\$2,580,310	


\$2,580,3
\$2,580,2
Total Fu
[

Indicates a change in project cost
Indicates removed from TIP (cost not reflected in total)
Indicates a project moved in from another TIP element
Indicates a project moved out to another TIP element (cost not reflected in total)
Indicates a new addition to the TIP
Indicates a new funding category

## Regional Highway Program

## FEDERAL-AID TARGET PROJECTS

Congestion Mitigation and Ai	r Quality Improvement Program	Federal Funds	State Funds	Total Funds	previous amount/notes
Bellingham	602493 Pulaski Blvd**	\$1,600,000	\$400,000	\$2,000,000	
Boston	604761 South Bay Harbor Trail (construction)	\$3,080,000	\$770,000	\$3,850,000	
Boston	601274 Tremont Street, Phase 1	\$0	\$0	\$0	\$1,456,000 moved to 2011
Somerville	604331 Somerville Community Path, Phase 1	\$0	\$0	\$0	\$3,487,611 moved to 2011
Weymouth	114906 Route 53 (Washington Street)/Middle Street	\$1,820,656	\$455,164	\$2,275,820	\$1,750,000
		Federal Funds	State/Local Funds	Total Funds	
Boston Region	Regionwide CMAQ Program	\$1,600,000	\$400,000	\$2,000,000	\$1,550,000
	Congestion Mitigation and Air Quality Improvement Program Total	\$8,100,656	\$2,025,164	\$10,125,820	
		Minimum CM	IAQ Regional Target	\$0	
National Highway System		Federal Funds	State Funds	Total Funds	previous amount/notes
Canton, Randolph & Westwood	87800 Route 128 Improvement Program Contract 3, Year Four of Six**	\$5,600,000	\$1,400,000	\$7,000,000	\$4,630,368
Dedham, Needham & Westwood	603206 Route 128 Improvement Program Contract 4, Year Two of Six**	\$8,000,000	\$2,000,000	\$10,000,000	\$6,073,682
Needham & Wellesley	603711 Route 128 Improvement Program Contract 5, Year One of Six**	\$0	\$0	\$0	\$5,048,780 contract not ready until 2012
	National Highway System Total	\$13,600,000	\$3,400,000	\$17,000,000	



# Staff Recommendation Option Two 2010 Element of the FFYs 2010 - 2013 TIP

Surface Transportation Progra	am	Federal Funds	State Funds	Total Funds	previous amount/notes
Arlington	604687 Massachusetts Ave	\$0	\$0	\$0	\$2,650,000 moved to 2011
Bellingham	602493 Pulaski Blvd**	\$8,805,208	\$2,201,302	\$11,006,510	\$7,500,000
Boston	601274 Tremont Street, Phase 1	\$0	\$0	\$0	\$744,000 moved to 2011
Danvers/Peabody	87612 Route 128 at Route 35 and Route 62**	\$7,360,000	\$1,840,000	\$9,200,000	\$3,000,000
Lexington	602133 Intersection Improvements at Route 2A and Waltham St	\$1,289,560	\$322,390	\$1,611,950	moved in from 2011, was \$1M
Everett	602382 Route 99 (Broadway)	\$1,947,312	\$486,828	\$2,434,140	\$2,161,720
Norwood	604916 Pleasant St at Morse St	\$738,496	\$184,624	\$923,120	\$600,000
Weymouth	601630 Route 18**	\$0	\$0	\$0	\$10,700,000 moved to 2011
	Surface Transportation Program Total	\$20,140,576	\$5,035,144	\$25,175,720	
Highway Safety Improvement	Program (HSIP) Project	Federal Funds	State Funds	Total Funds	
Danvers/Peabody	87612 Route 128 at Route 35 and Route 62**	\$3,437,368	\$859,342 \$850,342	\$4,296,710 \$4,206,710	
	Highway Safety Improvement Program Total	\$3,437,368	\$859,342	\$4,296,710	
		Minimum H	ISIP Regional Target	\$4,296,710	
Surface Transportation Progra	am/Enhancement	Federal Funds	State Funds	Total Funds	previous amount/notes
Ipswich	North Green Improvements (Construction)	\$0	\$0	\$0	\$1,076,235 moved to 2012
	Surface Transportation Program/Enhancement Total	\$0	\$0	\$0	
	Τ	al Dacienal Tau		ф <i>ЕС</i> <b>Е</b> 09 <b>Э</b> Е0	
		-	get Programming	\$56,598,250	programming less target
	Boston Region MPO	Kegional Target	with State Match	\$56,607,514	\$9,264
FEDERAL AID NON-TAR					. ,
High-Priority Projects (TEA-2		Federal Funds	State/Local Funds	Total Funds	previous amount/notes
Boston	Huntington Ave/Symphony Area Streetscape Constriction (HPP 447)	\$2,140,232	\$535,058	\$2,675,290	
Boston	Huntington Ave/Symphony Area Streetscape Construction (HPP 1811)	\$820,080	\$205,020	\$1,025,100	

High-Priority Projects (TEA-21)		Federal Funds	State/Local Funds	Total
Boston	Huntington Ave/Symphony Area Streetscape Constriction (HPP 447)	\$2,140,232	\$535,058	\$2,6
Boston	Huntington Ave/Symphony Area Streetscape Construction (HPP 1811)	\$820,080	\$205,020	\$1,0

## Staff Recommendation Option Two 2010 Element of the FFYs 2010 - 2013 TIP

High-Priority Projects (SAFE	TEA-LU)	Federal Funds	State/Local Funds	Total Funds	previous amount/notes
Boston	Warren St/Blue Hill Ave Construction (HPP 2129)	\$0	\$0	\$0	\$2,692,496 moved to 2011
Boston	Melnea Cass Blvd Construction (HPP 756)	\$0	\$0	\$0	\$2,423,248 moved to 2012
Boston	Melnea Cass Blvd Construction (HPP 4284)	\$0	\$0	\$0	\$5,007,375 moved to 2013
Hudson & Stow	604531 Assabet River Rail Trail (Design) (HPP 1761)**	\$0	\$0	\$0	\$326,250 programming dependent on Plan
Quincy	604664 Quincy Center Concourse, Phase II**	\$6,008,850	\$1,502,213	\$7,511,063	project moved in from 2009
Somerville	605219 Improvements to Broadway in East Somerville Construction (HPP 431)*	\$1,987,798	\$496,950	\$2,484,748	
Somerville	Assembly Square Construction (HPP 4281)	\$0	\$0	\$0	\$6,259,219 programmed in 2009 TIP
Somerville	604331 Somerville Community Path, Phase 1 Construction (HPP 2782)	\$0	\$0	\$0	\$1,012,389 moved to 2011
Walpole	605187 Washington St Construction (HPP 2431)	\$1,259,860	\$314,965	\$1,574,825	now reflect total available earmark
		High-Priori	ty Projects Total	\$15,271,026	

**Total Federal-Aid Highway Program** 

\* Additional money to be provided from outside sources


\*\* Project that should be included in the Plan

Indicates a change in project cost
Indicates removed from TIP (cost not reflected in total)
Indicates a project moved in from another TIP element
Indicates a project moved out to another TIP element (cost not reflected in total)
Indicates a new addition to the TIP
Indicates a new funding category

## Regional Highway Program

### FEDERAL-AID TARGET PROJECTS

Congestion Mitigation and A	ir Quality	Improvement Program	Federal Funds	State Funds	Total Funds	previous amount/notes
Boston	601274	Tremont Street, Phase 1	\$1,164,800	\$291,200	\$1,456,000	moved from 2010
Somerville	604331	Somerville Community Path, Phase 1	\$2,790,089	\$697,522	\$3,487,611	moved from 2010
			Federal Funds	State/Local Funds	Total Funds	
Boston Region		Regionwide CMAQ Program	\$1,600,000	\$400,000	\$2,000,000	\$1,550,000
	Conge	stion Mitigation and Air Quality Improvement Program Total	\$5,554,889	\$1,388,722	\$6,943,611	
			Minimum (	CMAQ Regional Target	\$0	
National Highway System			Federal Funds	State Funds	Total Funds	previous amount/notes
Canton, Randolph & Westwood	087800	Route 128 Improvement Program Contract 3, Year Five of Six**	\$4,800,000	\$1,200,000	\$6,000,000	\$9,000,000
Dedham, Needham & Westwood	603206	Route 128 Improvement Program Contract 4, Year Three of Six**	\$9,600,000	\$2,400,000	\$12,000,000	\$8,000,000
Needham & Wellesley	603711	Route 128 Improvement Program Contract 5, Year Two of Six**	\$0	\$0	\$0	\$10,527,000 contract not ready until 2012
		National Highway System Total	\$14,400,000	\$3,600,000	\$18,000,000	
Surface Transportation Prog	ram		Federal Funds	State Funds	Total Funds	previous amount/notes
Arlington	604687	Massachusetts Ave	\$2,120,000	\$530,000	\$2,650,000	moved from 2010
Boston	601274	Tremont Street, Phase 1	\$595,200	\$148,800	\$744,000	moved from 2010
Danvers/Peabody	87612	Route 128 at Route 35 and Route 62**	\$6,430,864	\$1,607,716	\$8,038,580	
Somerville	601820	Beacon Street	\$1,055,752	\$263,938	\$1,319,690	
Weymouth	601630	Route 18 **	\$8,560,000	\$2,140,000	\$10,700,000	from 2010
		Surface Transportation Program Total	\$6,430,864	\$1,607,716	\$23,452,270	



## Staff Recommendation Option Two FFY 2011 Element of the FFYs 2010 - 2013 TIP

Highway Safety Improvement	Program	n (HSIP) Project	Federal Funds	State Funds	Total Funds
Danvers/Peabody	87612	Route 128 at Route 35 and Route 62**	\$3,867,039	\$429,671	\$4,296,710
		Highway Safety Improvement Program Total	\$3,867,039	\$429,671	\$4,296,710
			Minim	um HSIP Regional Target	\$4,296,710
			Total Regional	Target Programming	\$53,768,826
		*Boston Region	MPO Regional To	arget with State Match	\$53,638,655
	*Boston Re	gion MPO Target minus AC projects and ongoing programs is then actualized by 4% for 2011			
		state target	\$54,526,295	target less AC/programs	\$22,191,005
		less AC/programs multiplied by 1.04	\$23,078,645	difference	\$887,640
		state target less difference (new target)	\$53,638,655		
FEDERAL AID NON-TAR	GET P	ROJECTS			
High-Priority Projects (TEA-2	21)		Federal Funds	State/Local Funds	Total Funds
Somerville	601820	Beacon Street Construction (HPP 248)*	\$2,064,248	\$516,062	\$2,580,310
Weymouth	601630	Route 18 Construction**	\$10,065,631	\$2,516,408	\$12,582,039
High-Priority Projects (SAFE)	ГEA-LU	)			
Arlington	604687	Massachusetts Ave Construction (HPP 47)	\$1,157,597	\$289,399	\$1,446,996
Boston		Warren St/Blue Hill Ave Construction (HPP 2129)	\$2,153,997	\$538,499	\$2,692,496
Boston		Melnea Cass Blvd Construction (HPP 756)	\$1,938,598	\$484,650	\$2,423,248
Boston		Melnea Cass Blvd Construction (HPP 4284)	\$4,005,900	\$1,001,475	\$5,007,375
Somerville	604331	Somerville Community Path, Phase 1 Construction (HPP 2782)	\$809,911	\$202,478	\$1,012,389
High-Priority Project (SAFET	EA-LU)	Other Match			
Section 129			Federal Funds	Other Funds	Total Funds
Arlington	604687	Massachusetts Ave Construction	\$750,000		\$750,000
			High-P	riority Projects Total	\$13,332,504
** Project that should be included in the Plan			Tot	al Highway Program	

#### ,768,826

programming less target
-\$130,171

2,580,310	
2,582,039	moved in from 2010
,446,996	moved in from 2010
2,692,496	moved in from 2010
2,423,248	moved in from 2010
,007,375	moved in from 2010
,012,389	moved in from 2010
al Funds	
\$750,000	moved in from 2010
332,504	

# Staff Recommendation Option Two FFY 2012 Element of the FFYs 2010 - 2013 TIP


Indicates a change in project cost	
Indicates removed from TIP (cost not reflected in total)	
Indicates a project moved in from another TIP element	
Indicates a project moved out to another TIP element (cost not reflected in total)	
Indicates a new addition to the TIP	
Indicates a new funding category	

## Regional Highway Program

### FEDERAL-AID TARGET PROJECTS

#### **Congestion Mitigation and Air Quality Improvement Program**

0 0		Federal Funds	State/Local Funds	Total Funds	
Poston Pagion	Regionwide CMAQ Program	\$1,600,000	\$400,000	\$2,000,000	\$1,550,000
Boston Region	Congestion Mitigation and Air Quality Improvement Program Total	\$1,600,000	\$400,000	\$2,000,000	\$1,550,000
	Congestion witigation and An Quanty improvement i rogram rotar	, ,		, ,	
		Minimum C	MAQ Regional Target	\$0	
National Highway System		Federal Funds	State Funds	Total Funds	
Canton, Randolph & Westwood	087800 Route 128 Improvement Program Contract 3, Year Six of Six**	\$4,800,000	\$1,200,000	\$6,000,000	\$5,150,243
Dedham, Needham & Westwood	603206 Route 128 Improvement Program Contract 4, Year Four of Six**	\$9,600,000	\$2,400,000	\$12,000,000	\$13,926,318
Needham & Wellesley	603711 Route 128 Improvement Program Contract 5, Year One of Six**	\$9,600,000	\$2,400,000	\$12,000,000	\$12,424,220
	National Highway System Total	\$24,000,000	\$6,000,000	\$30,000,000	
<b>Surface Transportation Prog</b>	gram	Federal Funds	State Funds	Total Funds	
Belmont	604688 Trapelo Road and Belmont St**	\$6,562,632	\$1,640,658	\$8,203,290	
Hudson	604812 Washington St (Route 85)**	\$6,480,000	\$1,620,000	\$8,100,000	
Somerville	Magon Square			\$0	\$3,100,000 ARRA funded
	Surface Transportation Program Total	\$13,042,632	\$3,260,658	\$16,303,290	
Highway Safety Improvement	nt Program (HSIP) Project	Federal Funds	State Funds	Total Funds	
Belmont	604688 Trapelo Road and Belmont St**	\$3,867,039	\$429,671	\$4,296,710	
	Highway Safety Improvement Program Total	\$3,867,039	\$429,671	\$4,296,710	
		Minimum	HSIP Regional Target	\$4,296,710	



# Staff Recommendation Option Two FFY 2012 Element of the FFYs 2010 - 2013 TIP

Surface Transportati	ion Program/Enhancement	Federal Funds	State Funds
Cambridge	605188 Cambridge Common (Construction)	\$0	\$0
Ipswich	North Green Improvements (Construction)	\$860,988	\$215,247
	Surface Transportation Program/Enhancement Total	\$860,988	\$215,247

#### Total Regional Target Programming \$

\*Boston Region MPO Regional Target with State Match

Federal Funds

\*Boston Region MPO Target minus AC projects and ongoing programs is then actuallized by 4% for 2011 and 2012

\$2	target less AC/programs	\$55,388,323	
\$	difference	\$25,296,810	less AC/programs multiplied by 1.04 for 2011 and 2012
		\$53,479,836	state target less difference (new target)

#### FEDERAL AID NON-TARGET PROJECTS

**High-Priority Projects (SAFETEA-LU)** 

High-Priority Projects Total Total Highway Program

State/Local Funds

\*\* Project that should be included in the Plan

Total Funds	previous amount/notes
\$1,000,000	\$1,000,000 moved to 2013
\$1,076,235	moved from 2010
\$1,076,235	
\$53,676,235	programming less target
\$53,479,836	-\$196,399

\$23,388,323 \$1,908,487

Total Funds

## Staff Recommendation Option Two FFY 2013 Element of the FFYs 2010 - 2013 TIP

## Regional Highway Program

### FEDERAL-AID TARGET PROJECTS

<b>Congestion Mitigation and A</b>	ir Quality Improvement Program	Federal Funds	State Funds	Total Funds	
Winchester, Woburn, Stoneham	Tri-Community Bikeway	\$4,060,468	\$1,015,117	\$5,075,585	previously in 2008 TIP, design paid for with
		Federal Funds	State/Local Funds	Total Funds	
Boston Region	Regionwide CMAQ Program	\$1,600,000	\$400,000	\$2,000,000	
	Congestion Mitigation and Air Quality Improvement Program Total	\$1,600,000	\$400,000	\$7,075,585	
		Minimum (	CMAQ Regional Target	\$8,593,420	
National Highway System		Federal Funds	State Funds	Total Funds	
Dedham, Needham & Westwood	603206 Route 128 Improvement Program Contract 4, Year Five of Six**	\$9,600,000	\$2,400,000	\$12,000,000	
Needham & Wellesley	603711 Route 128 Improvement Program Contract 5, Year Two of Six**	\$12,000,000	\$3,000,000	\$15,000,000	
	National Highway System Total	\$21,600,000	\$5,400,000	\$27,000,000	
Surface Transportation Prog	ram	Federal Funds	State Funds	Total Funds	
Chelsea	Beacham and Williams St	\$4,000,000	\$1,000,000	\$5,000,000	
Hanover	602602 Route 53 Reconstruction**	\$680,000	\$170,000	\$850,000	
Marlborough	604697 Reconstruction of Farm Road	\$2,173,848	\$543,462	\$2,717,310	
Natick	605034 Route 27**	\$4,666,295	\$1,166,574	\$5,832,869	
	Surface Transportation Program Total	\$11,520,143	\$2,880,036	\$14,400,179	
Highway Safety Improvemen	t Program (HSIP) Project	Federal Funds	State Funds	Total Funds	
Natick	605034 Route 27**	\$3,867,039	\$429,671	\$4,296,710	
	Highway Safety Improvement Program Total	\$3,867,039	\$429,671	\$4,296,710	
		Minimum	n HSIP Regional Target	\$4,296,710	

## Staff Recommendation Option Two FFY 2013 Element of the FFYs 2010 - 2013 TIP

Surface Transportation	n Program/Enhancement	Federal Funds	State Funds	Total Funds	
Cambridge	605188 Cambridge Common (Construction)	\$800,000	\$200,000	\$1,000,000	moved from 2012
	Surface Transportation Program/Enhancement Total	\$800,000	\$200,000	\$1,000,000	
		<b>Total Regional</b>	Target Programming	\$53,772,474	\$89,134
	*Boston Region I	MPO Regional Ta	rget with State Match	\$53,861,608	
*Boston Region MPO Target min	us AC projects and ongoing programs is then actualized by 4% for 2011, 2012, and 2013				
		\$57,408,851	target less AC/programs	\$28,408,851	
	less AC/programs multiplied by 1.04 for 2011, 2012 and 2013	\$31,956,094	difference	\$3,547,243	
	state target less difference (new target)	\$53,861,608			

#### FEDERAL AID NON-TARGET PROJECTS

High-Priority Projects (SAFETE	A-LU)	Federal Funds	State/Local Funds	Total Fund
Chelsea	Beacham and Williams St Construction (HPP 3538)	\$1,799,800	\$449,950	\$2,249,73
		High-Prio		
** Project that should be included in the Plan		<b>Total</b>	Highway Program	

<sup>5</sup>unds 9,750

	FFYs 2010 - 2013 TIP Developm	nent					
					Programmed	Project Cost	Amount in 2009 TIP
Bellingham	602493 Pulaski Blvd	2010	CMAQ NHS STP HSIP Earmark	\$2,000,000 \$11,006,510	\$13,006,510	\$13,006,510	\$9,500,000
Boston	604761 South Bay Harbor Trail	2010	CMAQ NHS STP HSIP Earmark	\$3,850,000	\$3,850,000	\$3,850,000	\$3,850,000
Weymouth	114906 Route 53 (Washington Street)/Middle Street	2010	CMAQ NHS STP HSIP Earmark	\$2,275,820	\$2,275,820	\$2,275,820	\$1,750,000
Boston Region	Regionwide CMAQ Program	2009	CMAQ NHS STP HSIP Earmark	n/a			
		2010	CMAQ NHS STP HSIP Earmark	\$2,000,000			
		2011	CMAQ NHS STP HSIP Earmark	\$2,000,000	\$8,000,000	n/a	\$1,550,000 (annually)
		2012	CMAQ NHS STP HSIP Earmark	\$2,000,000			
		2013	CMAQ NHS STP HSIP Earmark	\$2,000,000			
Lexington	602133 Route 2A at Waltham St.	2010	CMAQ NHS STP HSIP Earmark	\$1,611,950	\$1,611,950	\$1,661,950	\$1,000,000
Everett	602382 Route 99 (Broadway)	2010	CMAQ NHS STP HSIP Earmark	\$2,434,140	\$2,434,140	\$2,434,140	\$2,161,720
Norwood	604916 Pleasant St at Morse St	2010	CMAQ NHS STP HSIP Earmark	\$923,120	\$923,120	\$923,120	\$600,000

#### Index of Target Projects - Option One FFYs 2010 - 2013 TIP Development

Amount in 2009

					Programmed	Project Cost	Amount in 20 TIP
Canton, Randolph & Westwood	087800 Route 128 Improvement Program Contract 4	2009	CMAQ NHS STP HSIP Earmark	\$11,959,389			
		2010	CMAQ NHS STP HSIP Earmark	\$7,000,000			
		2011	CMAQ NHS STP HSIP Earmark	\$6,000,000	\$30,959,389	Contract Value \$53,219,389 paid off in 2012	
		2012	CMAQ NHS STP HSIP Earmark	\$6,000,000			
		2013	CMAQ NHS STP HSIP Earmark				
Dedham, Needham & Westwood	603206 Route 128 Improvement Program Contract 5	2009	CMAQ NHS STP HSIP Earmark	\$3,000,000			
		2010	CMAQ NHS STP HSIP Earmark	\$10,000,000			
		2011	CMAQ NHS STP HSIP Earmark	\$12,000,000	\$49,000,000	Full Contract Value \$61,000,000 from '09 - '14	
		2012	CMAQ NHS STP HSIP Earmark	\$12,000,000			
		2013	CMAQ NHS STP HSIP Earmark	\$12,000,000			
Needham & Wellesley	603711 Route 128 Improvement Program Contract 6	2009	CMAQ NHS STP HSIP Earmark				
		2010	CMAQ NHS STP HSIP Earmark				
		2011	CMAQ NHS STP HSIP Earmark		\$27,000,000	Full Contract Value \$72,000,000 from '12 - beyond '14	
		2012	CMAQ NHS STP HSIP Earmark	\$12,000,000		beyond 14	
		2013	CMAQ NHS STP HSIP Earmark	\$15,000,000			

Amount in 2009

					Programmed	Project Cost	Amount in 2009 TIP
Danvers/Peabody	87612 Route 128 at Routes 35 and 62	2009	CMAQ NHS STP HSIP Earmark	\$9,000,000			
		2010	CMAQ NHS STP HSIP Earmark	\$9,200,000 \$4,296,710	\$34,982,000	\$34,982,000	\$25,000,000
		2011	CMAQ NHS STP HSIP Earmark	\$12,485,290			
Concord & Lincoln	602984 Route 2 (Crosby's Corner)	2011	CMAQ NHS STP HSIP Earmark	\$10,000,000 \$3,177,736 \$4,296,710			
		2012	CMAQ NHS STP HSIP Earmark CMAQ	\$10,500,000 \$4,296,710	\$51,867,866	\$71,943,985	\$69,848,530
Ipswich	North Green Improvement Project	2013	NHS STP HSIP Earmark CMAQ	\$15,300,000 \$4,296,710			
	······	2009	NHS STP HSIP Enhancement CMAQ	\$91,800	\$91,800	\$1,168,035	\$904,600
		2011	NHS STP HSIP Enhancement	\$1,076,235	\$1,076,235		
Somerville	604331 Somerville Community Path, Phase 1	2011	CMAQ NHS STP HSIP Earmark	\$3,487,611 \$1,012,389	\$4,500,000	\$4,500,000	\$3,537,968
Boston	601274 Tremont Street , Phase 1	2011	CMAQ NHS STP HSIP Earmark	\$1,456,000 \$744,000	\$2,200,000	\$2,200,000	\$2,200,000
Arlington	604687 Massachusetts Ave	2012	CMAQ NHS STP HSIP Earmark Earmark	\$2,650,000 \$1,446,996 \$750,000	\$4,846,996	\$2,000,000	\$4,846,996
Weymouth	601630 Route 18 Roadway Improvements	2012	CMAQ NHS STP HSIP Earmark	\$5,250,000 \$7,291,047	\$26,032,093	\$26,100,000	\$23,082,039
		2013	CMAQ NHS STP HSIP Earmark	\$6,200,000 \$7,291,046			
Cambridge	605188 Cambridge Common	2009	CMAQ NHS STP HSIP Enhancement	\$180,000	\$180,000	\$1,180,000	\$1,180,000
		2012	CMAQ NHS STP HSIP Enhancement	\$1,000,000	\$1,000,000	<i>\$</i> ,200,000	÷2,200,000
Somerville	601820 Beacon Street	2013	CMAQ NHS STP HSIP Earmark	\$1,319,690 \$2,580,310	\$3,900,000	\$3,900,000	\$3,900,000

	FFYs 2010 - 2013 TH	Development					Amount in 200
Bellingham	602493 Pulaski Blvd		CMAQ	\$2,000,000	Programmed	Project Cost	TIP
Dennigham	002473 Tulaski Diva	2010	NHS STP HSIP Earmark	\$11,006,510	\$13,006,510	\$13,006,510	\$9,500,000
Boston	604761 South Bay Harbor Trail	2010	CMAQ NHS STP HSIP Earmark	\$3,850,000	\$3,850,000	\$3,850,000	\$3,850,000
Weymouth	114906 Route 53 (Washington Street)/Middle Street	2010	CMAQ NHS STP HSIP Earmark	\$2,275,820	\$2,275,820	\$2,275,820	\$1,750,000
Boston Region	Regionwide CMAQ Program	2009	CMAQ NHS STP HSIP Earmark	n/a			
		2010	CMAQ NHS STP HSIP Earmark	\$2,000,000	-		
		2011	CMAQ NHS STP HSIP Earmark CMAQ	\$2,000,000	\$8,000,000	n/a	\$1,550,000 (annually)
		2012	NHS STP HSIP Earmark CMAQ	\$2,000,000	-		
		2013	NHS STP HSIP Earmark	\$2,000,000			
Lexington	602133 Route 2A at Waltham St.	2010	CMAQ NHS STP HSIP Earmark	\$1,611,950	\$1,611,950	\$1,661,950	\$1,000,000
Everett	602382 Route 99 (Broadway)	2010	CMAQ NHS STP HSIP Earmark	\$2,434,140	\$2,434,140	\$2,434,140	\$2,161,720
Norwood	604916 Pleasant St at Morse St	2010	CMAQ NHS STP HSIP Earmark	\$923,120	\$923,120	\$923,120	\$600,000
Canton, Randolph & Westwood	087800 Route 128 Improvement Program Contract 4	2009	CMAQ NHS STP HSIP Earmark	\$11,959,389			
		2010	CMAQ NHS STP HSIP Earmark	\$7,000,000			
		2011	CMAQ NHS STP HSIP Earmark	\$6,000,000	\$30,959,389	Contract Value \$53,219,389 paid off in 2012	
		2012	CMAQ NHS STP HSIP Earmark	\$6,000,000			
		2013	CMAQ NHS STP HSIP Earmark				

#### Index of Target Projects - Option Two FFYs 2010 - 2013 TIP Development

Amount in 2009

					Programmed	Project Cost	Amount in 2009 TIP
Dedham, Needham & Westwood	603206 Route 128 Improvement Program Contract 5	2009	CMAQ NHS STP HSIP Earmark	\$3,000,000			
		2010	CMAQ NHS STP HSIP Earmark	\$10,000,000			
		2011	CMAQ NHS STP HSIP Earmark	\$12,000,000	\$49,000,000	Full Contract Value \$61,000,000 from '09 - '14	
		2012	CMAQ NHS STP HSIP Earmark	\$12,000,000			
		2013	CMAQ NHS STP HSIP Earmark	\$12,000,000			
Needham & Wellesley	603711 Route 128 Improvement Program Contract 6	2009	CMAQ NHS STP HSIP Earmark				
		2010	CMAQ NHS STP HSIP Earmark				
		2011	CMAQ NHS STP HSIP Earmark		\$27,000,000	Full Contract Value \$72,000,000 from '12 - beyond '14	
		2012	CMAQ NHS STP HSIP Earmark	\$12,000,000			
		2013	CMAQ NHS STP HSIP Earmark	\$15,000,000			
Danvers/Peabody	87612 Route 128 at Routes 35 and 62	2009	CMAQ NHS STP HSIP Earmark	\$9,000,000			
		2010	CMAQ NHS STP HSIP Earmark	\$9,200,000 \$4,296,710	\$34,832,000	\$34,982,000	\$25,000,000
		2011	CMAQ NHS STP HSIP Earmark	\$8,038,580 \$4,296,710			
Arlington	604687 Massachusetts Ave	2011	CMAQ NHS STP HSIP Earmark Earmark	\$2,650,000 \$1,446,996 \$750,000	\$4,846,996	\$2,000,000	\$4,846,996
Boston	601274 Tremont Street . Phase 1	2011	CMAQ NHS STP HSIP Earmark	\$1,456,000 \$744,000	\$2,200,000	\$2,200,000	\$2,200,000
Somerville	601820 Beacon Street	2011	CMAQ NHS STP HSIP Earmark	\$1,319,690 \$2,580,310	\$3,900,000	\$3,900,000	\$3,900,000
Weymouth	601630 Route 18 Roadway Improvements	2011	CMAQ NHS STP HSIP Earmark	\$10,700,000 \$12,582,039	\$23,282,039	\$26,100,000	\$23,082,039

			1		Programmed	Project Cost	Amount in 2009 TIP
Somerville	604331 Somerville Community Path, Phase 1	2011	CMAQ NHS STP HSIP Earmark	\$3,487,611 \$1,012,389	\$4,500,000	\$4,500,000	\$3,537,968
Belmont	604688 Trapelo Road and Belmont St	2012	CMAQ NHS STP HSIP Earmark	\$8,203,290 \$4,296,710	\$12,500,000	? Aprox \$12- \$13M	
Hudson	604812 Washington St (Route 85)	2012	CMAQ NHS STP HSIP Earmark	\$8,100,000	\$8,100,000	\$8,100,000	
Ipswich	North Green Improvement Project	2009	CMAQ NHS STP HSIP Enhancement	\$91,800	\$91,800	\$1.1/0.025	\$99.4 C00
		2012	CMAQ NHS STP HSIP Enhancement	\$1,076,235	\$1,076,235	\$1,168,035	\$904,600
Cambridge	605188 Cambridge Common	2009	CMAQ NHS STP HSIP Enhancement	\$180,000	\$180,000	¢1 100 000	¢1 100 000
		2013	CMAQ NHS STP HSIP Enhancement	\$1,000,000	\$1,000,000	\$1,180,000	\$1,180,000
Winchester, et al.	604652 Tri-Community Bikeway	2013	CMAQ NHS STP HSIP Earmark	\$5,075,585	\$5,075,585	\$5,075,585	design paid for with ENH in 2008
Chelsea	Williams and Beacham Sts	2013	CMAQ NHS STP HSIP Earmark	\$5,000,000 \$2,249,750	\$7,249,750	?	new
Hanover	602602 Route 53 Reconstruction	2013	CMAQ NHS STP HSIP Earmark	\$850,000	\$850,000	\$850,000	new
Marlborough	604697 Reconstruction of Farm Road	2013	CMAQ NHS STP HSIP Earmark	\$2,717,310	\$2,717,310	\$2,717,310	new
Natick	605034 Route 27	2013	CMAQ NHS STP HSIP Earmark	\$5,832,869 \$4,296,710	\$10,129,579	\$10,129,579	new

		T	Projects II	ncluded in (	<b>Jpuons On</b>	e and 1 wo	•						1	1
Project ID	Municipality	Project	Description	Design Status	Lastest Submission to MassHighway	Cost	Crash Rate	Bicycle Accommodations	Pedestrian Accommodations	Involved in CTPS Study	In the RTP	EJ Area	Land Use	Economic Developmen
	Danvers & Peabody	Route 128	Safety improvement project that will reconstruct and widen Route 128 to include an outside and inside shoulder. A precast concrete median barrier will be installed.	100% received	9/17/2007	\$34,982,000				Х			2	0
602493	Bellingham	Pulaski Blvd.	Improvements include widening the roadway, rehabilitating the pavement, improving the signals, and providing pedestrian safety.	100% submitted	12/4/2008	\$2,000,000 (\$13,006,510)	279	x	X				1	2
602133	Lexington	Route 2 & Waltham St.	Intersection improvement project that will modify state highway traffic signal locations and upgrade the statewide highway lighting system.	75% submitted	12/5/2008	\$1,611,950	100	X	X				0	1
601820	Somerville	Beacon St.	Reconstructing to include new sidewalks, curbing, drainage, and signal improvements.	75% submitted	3/25/2004	\$1,319,690	60	X	X			X	4	2
604916	Norwood	Pleasant St. & Morse St.	Reconstruction of intersection that includes installation of traffic signals, curbing, signage, and upgraded drainage.	75% submitted	9/5/2008	\$923,120	19	x	X				2	1
114906	Weymouth	Route 53	Roadway project includes traffic signals improvements, road widening, and new sidewalks, signs and pavement markings.	75% submitted	1/7/2002	\$2,275,820				X			2	1
602382	Everett	Route 99 (Broadway)	Reconstruction to upgrade signal system to include left-turn phasing to improve safety and traffic flow. Also includes sidewalk reconstruction to improve pedestrian safety.	25% received	12/4/2008	\$2,434,140	131		X			x	2	2
604331	Somerville	Community Bike Path	Construction of a 2-mile multi-use path that will connect the Minuteman Commuter Bikeway to the Paul Dudley White Paths along the Charles River.	25% received	12/15/2006	\$4,500,000	1	X	X			X	4	2
604761	Boston	South Bay Harbor Trail	Construction of a multi-use trail and a pedestrian trail originating at Ruggles Station and extending to the Fan Pier. Connects with the existing at Ruggles Southwest Corridor Trail.	25% submitted	3/12/2009	\$3,850,000	186	X	X				4	3
604687	Arlington	Mass Ave.	Design of Massachusetts Ave. reconstruction that will include new bicycle and pedestrian accommodations to improve safety.	PRC approved	12/1/2005	\$2,650,000	104 (#101 out of top 200)	X	X				4	2
605188	Cambridge	Cambridge Common	Reconstruction of the bicycle and pedestrian paths in Cambridge Common.	PRC approved	6/12/2008	\$1,000,000	65	X	X			X	5	1
601630	Weymouth	Route 18	Reconstruction & widening project that includes Bridge W-32-13 Route 18 over the Old Colony Railroad (MBTA).	PRC approved	12/11/1995	\$26,100,000					х		5	2

			Proj	ects Include	d in Option	n Two								
Project ID	Municipality	Project	Description	Design Status	Lastest Submission to MassHighway	Cost	Crash Rate	Bicycle Accommodations	Pedestrian Accommodations	Involved in CTPS Study	In the RTP	EJ Area	Land Use	Economic Development
	Winchester, Woburn, Stoneham	Tri-Community Bikeway	Bikeway construction project to link Wedgemere Station (Winchester) with Horn Pond (Woburn) and Recreation Park (Stoneham) and provide non-motorized transportation access.	25% approved	10/15/2008	\$5,075,585	28	X	x				5	3
604688	Belmont	Trapelo Rd.	Reconstruction project to provide signal, sidewalk, bicycle, and streetscape improvements. Includes construction of new culvert at Beaver Brook to alleviate flooding.	25% received	10/22/2007	\$12,500,000	337	X	X	X			5	3
602602	Hanover	Route 53	Intersection improvement that includes installation a new traffic signal, resurfacing, signage, and widening.	25% submitted	7/10/2006	\$850,000	8	X		X			1	1
604812	Hudson	Route 85	Reconstruction project that includes adding left-turn lanes, signalizing intersections, and sidewalks to improve safety, traffic flow, and bicycle and pedestrian accommodations.	25% submitted	7/31/2008	\$8,100,000	353	x	X		x		2	3
605034	Natick	Route 27	Reconstruction project that includes minor roadyway widening, pavement reconstruction, improved sidewalks, and upgraded signals.	25% submitted	6/26/2009	\$10,129,579			X					
604697	Marlborough	Farm Road	Last phase of a three phase reconstruction project that will improve safety through roadway improvements, signalization, and sidewalk accommodations.	25% submitted	2/8/2008	\$2,717,310	61		x				1	0
DM0342	Chelsea	Beacham St. & Williams St.	Reconstruction of the corridor to include drainage, lighting, sidewalks, curbing, crosswalks, street trees, signage, and a signal at the Beacham St. and Market St. intersection.	Conceptual		\$4,500,000	72	X	X	x		X	5	1
			Project Included in (	<b>Option</b> Two	But Remov	ved From	Option	n One		L				
601274	Boston	Tremont St.	Reconstruction of Tremont St. from Court St. to Boylston St. to improve safety through new sidewalks and wheelchair ramps, and the upgrading of traffic control signals.	25% submitted	11/9/2006	\$2,200,000	56	X	X				5	2
		1	Project Included in (	<b>Option One</b>	But Remov	ed From (	Optior	n Two						
602984	Concord and Lincoln	Crosby's Corner	Provides safety improvements at Crosby's Corner (intersection of Route 2, Cambridge Turnpike and Route 2A/ the Concord Turnpike). Construction of neighborhood service roads which will be parallel to Route 2 and the constructing a bridge to carry Route 2 over the other routes (grade seperation). Starts at the Bedford Road intersection in Lincoln and extends to 300 feet west of Sandy Pond Road in of Concord.	75% submitted	11/7/2008	\$71,943,985	143		X	x	x		2	2